Wiltshire Council Where everybody matters

## AGENDA SUPPLEMENT (1)

Eastern Area Planning Committee
Wessex Room, Corn Exchange, Market Place, Devizes SN10
Thursday 29 November 2018
3.00 pm

#### The Agenda for the above meeting was published on 21 November 2018. Additional documents are now available and are attached to this Agenda Supplement.

Please direct any enquiries on this Agenda to Tara Shannon, of Democratic Services, County Hall, Bythesea Road, Trowbridge, direct line 01225 718352 or email tara.shannon@wiltshire.gov.uk

Press enquiries to Communications on direct lines (01225)713114/713115.

This Agenda and all the documents referred to within it are available on the Council's website at <u>www.wiltshire.gov.uk</u>

#### 7 Planning Applications (Pages 3 - 48)

DATE OF PUBLICATION: 12/12/2018

This page is intentionally left blank



# Eastern Area Planning Committee

29<sup>th</sup> November 2018

**7a) 18/02400/FUL Former Naafi, Station Road, Tidworth, Salisbury, SP9 7NR** Construction of hardware and DIY store (with associated warehousing and open storage) and 8 residential units, with associated landscaping and parking.

#### **Recommendation: Approve with Conditions**






#### Site Location Plan

#### Aerial Photography

# View looking from south west (Station Road) across the front of the site.



### View looking north from Station Road



#### View further across the site from Station Road



### View looking across the Drummer Lane car park



### Looking away from the site across the car park



### Drummer Lane car park



### View from the rear looking in the direction of Station Road



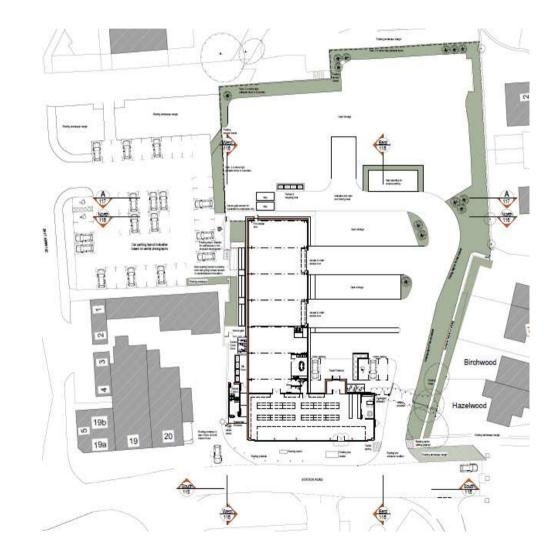
### View looking across site towards Station Road



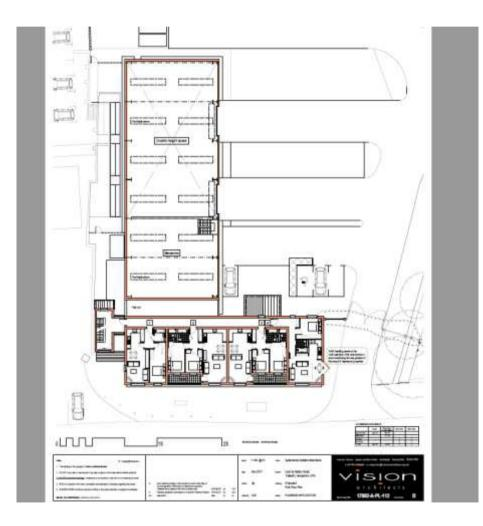
### View from Station Road



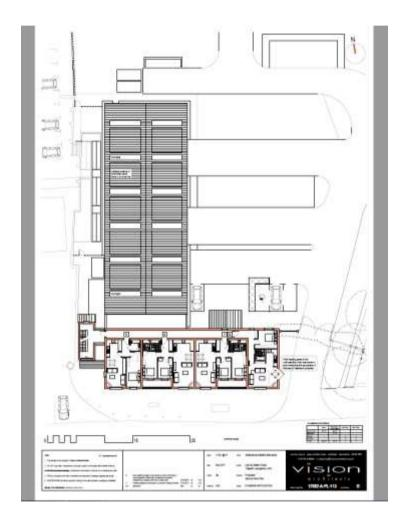
### Site plan



### First floor plan



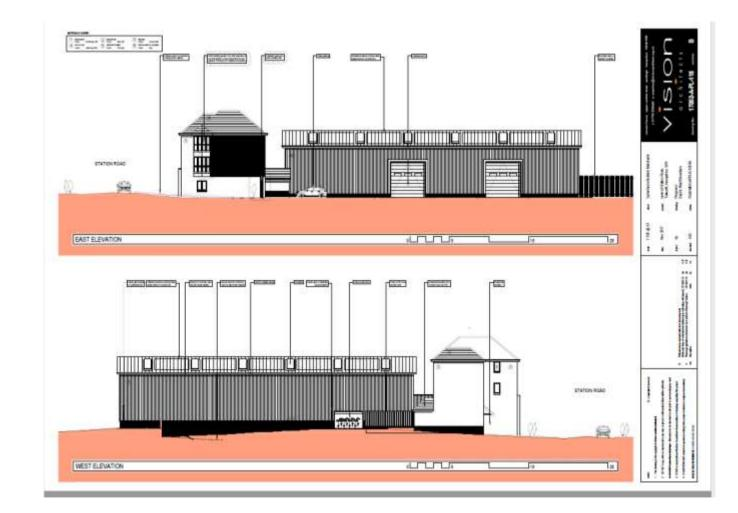
### Second floor



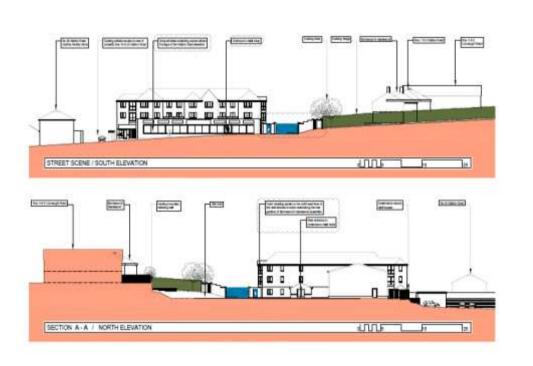
#### Front and rear elevations



### Side elevations



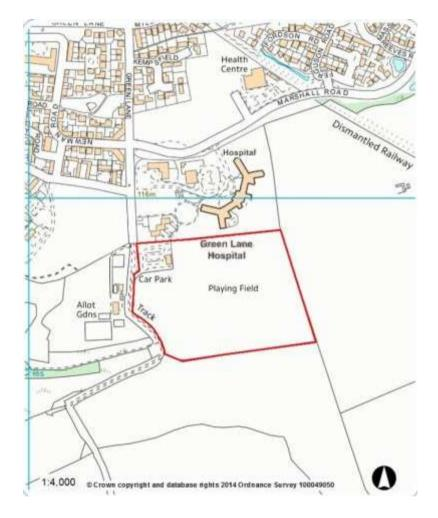
Sections through site



 	1	- 118.811	ŧ	an USE \$10 an Interesting and
		1	۲	Personal Person of the Person
1 Manual Street	1	* 1	f	
and an	1	1	1	NULL PARTY AND ADDRESS

#### 7b) 18/03498/FUL Sports Field, Green Lane, Devizes

Provision of new football pavilion and changing facilities for Devizes Town Council and to form new headquarters for Wiltshire FA. Reconfiguration of car park and newly laid out football pitches **Recommendation: Approve with Conditions** 





#### **Aerial Photography**

#### Site Location Plan



Page 21

View of playing field from north west corner of the site looking south eastwards



View from playing field looking to the north west of the site towards the car park



Page 23

View of existing car park



View of the northern boundary looking east – there is a pronounced small slope at the car park end that dies away towards the east.



View of the eastern boundary, from the north-eastern corner of the site running south



View of the eastern boundary – it 'bulks up' in the middle and already has a double row of young trees in part of it



# View from playing field looking to the southern boundary of the site towards the skatepark



#### View of Green Lane towards proposed entrance

©Google Maps



View of Green Lane at junction with Byron Road approaching the site

©Google Maps



View of Marshall Road approaching roundabout with Green Lane exit (route traffic to the site must take)

©Google Maps

#### Full site plan including proposed landscaping









#### Pavilion Building Floor Plans

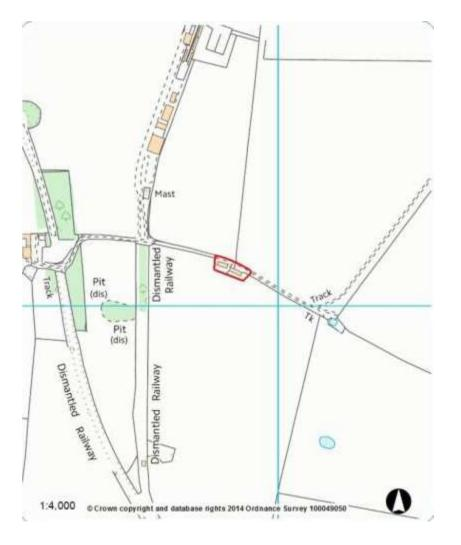
First floor plan 1:100

D 25 EE IN UPDATES WELFIED TO ESTIMATIONE 0 V322 IN ARCIGOMENTS POLLOWING GLONE UPDATES 8 0752 TR AMERICAD TO CLEAR'S AEQUINEMENTS 4 1121 IN REDMANS INVERSE

#### 7c) 18/05252/FUL Savernake Park Farm, Savernake, SN8 4NE

Change of use of redundant agricultural storage buildings into a flexible events space and associated development

#### **Recommendation: Refuse**





Aerial Photography

#### Site Location Plan



### View of South (side) Elevation of Barn No. 2



### View of East (end) elevation of Barn No. 2



View inside Barn No. 2



View of roof of Barn No. 2




## View of North (side) elevation of Barn No. 1



## View of South (side) elevation of Barn No. 1



### View of South (side) elevation of Barn No. 1



#### View of East (end) elevation of Barn No. 1

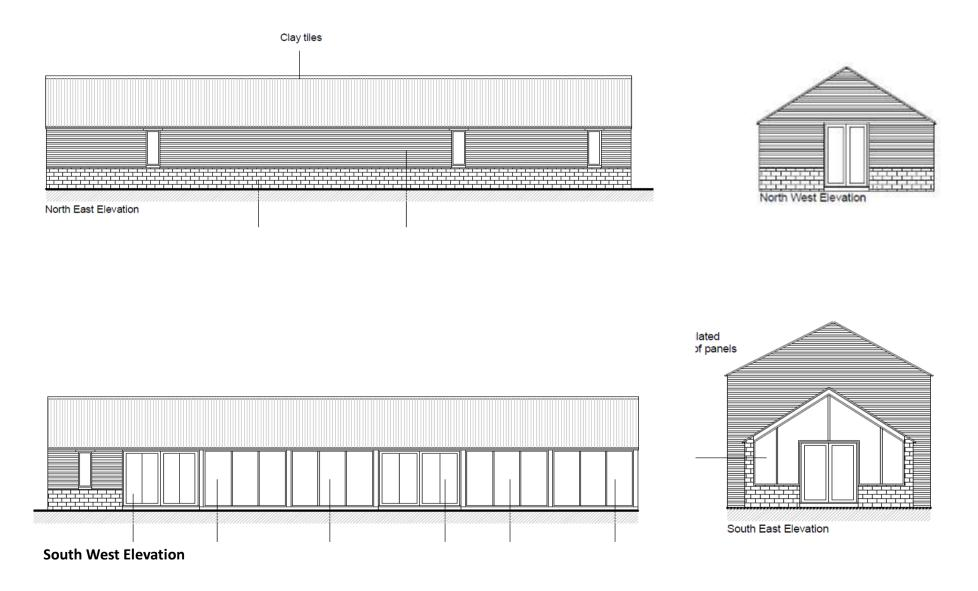


### View to the North of the site



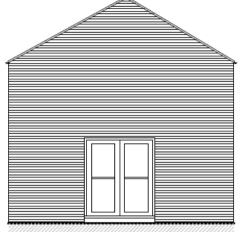
View to the East of the site

#### Barn 1 – Elevations



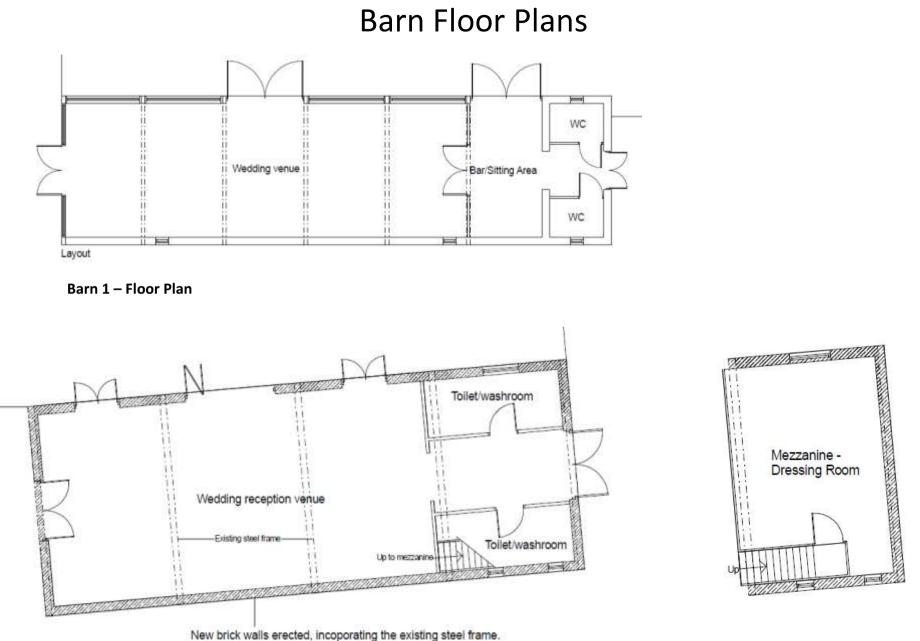
#### Barn 2 – Elevations





North West & South East Elevation

North East Elevation



Barn 2 – Floor Plan

Barn 2 – Mezzanine Floor Plan



# Eastern Area Planning Committee

29<sup>th</sup> November 2018